

Wednesday, March 31, 2021

NOTICE: Public attendance at public meetings is restricted due to COVID-19 concerns. To access and participate in meetings remotely, please call 641-939-8108 for meeting information.

- 9:00 A.M. Call To Order
 Courthouse Large Conference Room
- 2. Pledge Of Allegiance
- 3. Approval Of Agenda
- 4. Approval Of Minutes

Documents:

03-10-2021 MINUTES.PDF

5. Approval Of Claims For Payment

Documents:

VENDOR PUBLICATION REPORT 3.31.21.PDF

- 6. Emergency Management Update
- 7. Public Health Update
- 8. Utility Permits & Secondary Roads Department

Documents:

UTILITY PERMIT APPLICATION UT-003.PDF

- 9. Public Comments
- 10. Approve Final Plans For L-C042(9040)—73-42 Bridge 9040, X Avenue over Pine Creek

Documents:

L-C042(9040)--73-42 FINAL PLANS.PDF

- 11. Request From Gehrke Inc. To Enter County Home Ground For Tiling Purposes
- 12. Applications For Family Farm Tax Credit

Documents:

FF TAX CREDIT APPLICATION - BREEZE HILL FARM.PDF
FF TAX CREDIT APPLICATION - BROWN AND NELSON.PDF
FF TAX CREDIT APPLICATION - HEIDEN TRUST AND HEIDEN.PDF
FF TAX CREDIT APPLICATION - KIBURZ.PDF
FF TAX CREDIT APPLICATION - NELSONS.PDF
FF TAX CREDIT APPLICATION - TRAMPE.PDF

13. Application For Membership To Iowa River Valley Early Childhood Area Board

Documents:

KUBE LETTER 3-15-2021.PDF

- 14. Approval Of IGHCP Insurance Renewal
- 15. Change Of Status Secondary Roads

Documents:

CHANGE OF STATUS - SECONDARY ROADS.PDF

- 16. Discussion With Possible Action On FY 2020/2021 Budget Amendment
- 17. Other Business
- 18. Adjournment/Recess
- 9:30 A.M. Drainage
 VIEW REGULAR DRAINAGE MEETING AGENDA Courthouse Large Conference Room
- 10:30 A.M. Drainage District 56 Landowners' Meeting Emergency Operations Center
- 21. 11:30 A.M. Motion For Closed Session Pursuant To Iowa Code Section 21.5(1)(C) Courthouse Large Conference Room

HARDIN COUNTY BOARD OF SUPERVISORS MINUTES – MARCH 10, 2021 WEDNESDAY - 9:00 A.M. COURTHOUSE LARGE CONFERENCE ROOM

Chair BJ Hoffman called the meeting to order. The meeting was held electronically due to COVID-19 public health risks. Also present were Supervisors Reneé McClellan and Lance Granzow; and Michael Pearce, Thomas Craighton, Taylor Roll, Jolene Pieters, Darrell Meyer, Justin Jensen, Lori Kadner, and Angela Silvey. Attending via Zoom: Pauline Lloyd, Tifani Eisentrager, Justin Ites, Lisa Lawler, Lori Kadner, Rocky Reents, Connie Mesch, JD Holmes, Curt Groen, Elaine Loring, Machel Eichmeier, Abby Flatness, Angela De La Riva, Shane Glinski, Donna Juber, Cheryl Lawrence, Allison Scott, Megan Harrell, Julie Duhn, and Mark Buschkamp.

The Pledge of Allegiance was recited.

McClellan moved, Granzow seconded to approve the agenda as posted. Motion carried.

Granzow moved, McClellan seconded to approve the March 10, 2021 claims for payment. Motion carried.

Emergency Management Update:

Thomas Craighton, Emergency Management Coordinator, reported on the snow guard project at the EOC building, Alert Iowa sign-up efforts, and the City of Union's FEMA claim.

Public Health Update:

Rocky Reents, Public Health Coordinator, reported on COVID-19 case data and vaccine administration.

Utility Permits: None.

Secondary Roads:

County Engineer Taylor Roll reported he will be attending a preconstruction meeting with the Iowa DOT regarding paving Highway 65 from Hubbard to Highway 30. In addition, Roll received a second agreement for design work on the Alden bridge showing costs higher than anticipated. Roll will ensure the City approves of the costs before the County signs the agreement.

Public Comments:

Donna Juber asked if the Supervisors and county attorney would defend County employees against allegations of election fraud after the county auditor and State found no evidence of election fraud.

Julie Duhn commented on the activity on the Hardin County Courthouse (Iowa) Facebook page.

Questions were received from Pauline Lloyd.

Justin Jensen, regional director for Sen. Joni Ernst, introduced himself.

Granzow moved, McClellan seconded to amend his motion setting the public hearing on the FY 2022 maximum property tax levy, changing the date and time from March 10, 2021 at 9:02 a.m. to March 19, 2021 at 8:15 a.m., in the Large Conference Room or via Zoom. Motion carried.

At 9:18 a.m. the Chair opened the public hearing on the proposed authorization of a loan agreement and issuance of not to exceed \$17,000,000 General Obligation Urban Renewal Refunding Capital Loan Notes of the County for essential county purposes.

Publication of notice of hearing was verified.

No written or oral objections were received.

McClellan moved, Granzow seconded to close the public hearing. Motion carried.

McClellan moved, Granzow seconded that the following Resolution No. 2021-12, Resolution Instituting Proceedings to Take Additional Action for the Authorization of a Loan Agreement and the Issuance of Not to Exceed \$17,000,000 General Obligation Urban Renewal Refunding Capital Loan Notes, be adopted. Roll Call Vote: "Ayes" McClellan, Granzow, and Hoffman. "Nays" None. Resolution No. 2021-12 is hereby adopted as follows:

RESOLUTION NO. 2021-12

RESOLUTION INSTITUTING PROCEEDINGS TO TAKE ADDITIONAL ACTION FOR THE AUTHORIZATION OF A LOAN AGREEMENT AND THE ISSUANCE OF NOT TO EXCEED \$17,000,000 GENERAL OBLIGATION URBAN RENEWAL REFUNDING CAPITAL LOAN NOTES

WHEREAS, pursuant to notice published as required by law, the Board of Supervisors has held a public meeting and hearing upon the proposal to institute proceedings for the authorization of a Loan Agreement and the issuance of not to exceed \$17,000,000 General Obligation Urban Renewal Refunding Capital Loan Notes, for essential county purposes, in order to provide funds to pay the costs of the settlement, adjustment, renewing, or extension of any part or all of the legal indebtedness of the County including refunding of the General Obligation Urban Renewal Bonds, Series 2012, dated October 11, 2012, and has considered the extent of objections received from residents or property owners as to the proposed issuance of Notes; and following action is now considered to be in the best interests of the County and residents thereof.

NOW, THEREFORE, BE IT RESOLVED BY THE BOARD OF HARDIN COUNTY, STATE OF IOWA:

Section 1. That this Board does hereby institute proceedings and take additional action for the authorization and issuance in the manner required by law of not to exceed \$17,000,000 General Obligation Urban Renewal Refunding Capital Loan Notes, for the foregoing essential county purposes.

PASSED AND APPROVED this 10th day of March, 2021.

/s/ BJ Hoffman Chairperson

ATTEST:

/s/ Jolene Pieters
County Auditor

McClellan moved, Granzow seconded to approve the UMB engagement agreement and disclosures. Motion carried.

Granzow moved, McClellan seconded to approve the Joint Application Form for the Iowa River Trail. Motion carried.

McClellan moved, Granzow seconded to approve the Auditor's Monthly Report for February 2021. Motion carried.

Other Business: None.

Granzow moved, McClellan seconded to adjourn. Motion carried.

At 10:45 a.m. the Board met to discuss matters presently in litigation. The meeting was held electronically due to COVID-19 public health risks. In attendance: Supervisors Hoffman, McClellan, and Granzow; and Michael Pearce and Angela Silvey. Attorney Carl Salmons joined via telephone.

Granzow moved, McClellan seconded to go into closed session under Iowa Code Section 21.5(1)(c). Roll Call Vote: "Ayes" Granzow, McClellan, and Hoffman. "Nays" None. Motion carried. The Board entered closed session at 10:49 a.m.

Following discussion, McClellan moved, Granzow seconded to exit closed session. "Ayes" McClellan, Granzow, and Hoffman. "Nays" None. Motion carried. Closed session ended at 11:02 a.m.

Donna Juber joined the meeting via Zoom.

McClellan moved, Granzow seconded to give Carl Salmons permission to file an interlocutory appeal in the McVey case. Motion carried.

At 11:03 a.m. Granzow moved, McClellan seconded to adjourn. Motion carried.

At 1:00 p.m. the Board met for a hospital bond refinancing work session. The meeting was held electronically due to COVID-19 public health risks. In attendance: Supervisors Hoffman, Granzow, and McClellan; and Michael Pearce, Machel Eichmeier, Jolene Pieters, and Angela Silvey. Attending via telephone: Darrell Meyer, Kristin Cooper, Tim Oswald, and Scott Crist.

Kristin Cooper, Ahlers & Cooney PC, cautioned the meeting about to take place would contain discussion about sensitive information. County Attorney Darrell Meyer recommended the Board adjourn and two of its members leave, and then a conversation could take place that would not be considered a public meeting.

At 1:07 p.m. Granzow moved, McClellan seconded to adjourn. Motion carried.

At 1:46 p.m. Vice-chair McClellan called to order the meeting with Iowa Falls economic development representatives. The meeting was held electronically due to COVID-19 public health risks. Present: Supervisors McClellan and Granzow; and Mark Buschkamp, Steve Howard, Roger Nissly, Michael Pearce, Dan Stockdale, Angela De La Riva, and Angela Silvey. Attending via Zoom: Aaron Budweg. Supervisor Hoffman was absent.

Discussion was held on Iowa Falls Area Development Corporation's FY 2021/2022 funding request versus the amount the County budgeted. It was asked if IFADC could have both a budgeted amount and come to the County with special funding requests. Granzow replied yes.

Also discussed was IFADC's and Hardin County Economic Development's boundary lines and working together on projects when necessary.

At 2:17 p.m. Jolene Pieters joined the meeting.

Discussion turned to improving communication between IFADC and the Board of Supervisors. Granzow suggested IFADC come to Board meetings monthly and give a presentation. Granzow also suggested Hansen Family Hospital's board do the same but on a quarterly basis.

The meeting adjourned at 2:30 p.m.								
BJ Hoffman, Chair	Jolene Pieters							
Board of Supervisors	Hardin County Auditor							



Hardin County

Vendor Publication Report

Payment Date Range: 03/31/2021 - 03/31/2021

Vendor Name	Vendor Number	Total Payments
Ackley Public Library	648V	761.11
Alden Public Library	649V	1,522.22
Alliant Energy	4253V	2,101.39
Angela De La Riva	100411	276.30
Campbell Supply Co	620V	188.44
Casey's General Store-Eldora	62974V	40.00
Caterpillar Financial Services	2434V	3,093.26
Center Associates	883V	301.00
CenturyLink 2956	4569V	386.59
City of Eldora	510V	1,522.22
City of Hubbard	61554V	62.35
City of Iowa Falls	509V	1,522.22
City of New Providence	515V	32.48
Coleman Moore Co.	63513V	3,650.00
Cooley Pumping LLC	61963V	150.00
Culligan	857V	186.08
Dale Howard	855V	171.81
Devere Company Inc	2570V	149.00
Eldora City Ambulance	62606V	180.00
Galls Incorporated	1389V	179.98
GATR Truck Center	100679	108.87
Government Forms and Supplies	2378V	91.25
Greenbelt Home Care	61807V	8,416.66
Grundy Co. Memorial Hospital	62473V	379.00
Hardin Co Agriculture Soc	545V	2,000.00
Hardin County Sheriff	1452V	9,166.66
Hubbard Public Library	651V	1,522.22
Iowa Department of Transportation	1007V	6,309.00
ISACA	5400V	225.00
ISCTA	5942V	150.00
Jody L Mesch	58E	40.00
JPZ Products	100483	63.00
Knight Sanitation	993V	209.00
Mail Services LLC	63827V	539.10
Marla Kay Williams	2268V	296.20
Marti Brooks	100705	50.00
McDowell & Sons Contractors, Inc.	62529V	330.00
Merlin Reid, Landlord	61865V	300.00
Mid-America Publishing Corp	62056V	95.49
Quaker Security LLC	100507	2,550.00
Radcliffe Public Library	653V	1,522.22
Richard Brockmeyer	2757V	60.00
Sadler Power Train Inc	5067V	281.44
Steamboat Rock Library	654V	1,522.22
Stokes Welding	2590V	188.00
Storey Kenworthy	61798V	306.88
Summit Food Service LLC	2332V	4,424.09
Union Public Library	655V	1,522.22
Van Wall Equipment, Inc.	2924V	71.98
Vanguard Appraisals, Inc	5433V	5,400.00
VISA	150V	2,003.62
Walmart Community	62446V	47.39
Wet Pet Outlet	62545V	58.97
William J Hoffman	596E	33.97
Windstream Communications	62349V	2,112.84

3/26/2021 11:40:19 AM Page 1 of 2

Vendor Publication Report Vendor Name

Z & Z Glass

Payment Date Range: 03/31/2021 - 03/31/2021
Vendor Number Total Payments

62420V

Grand Total: 69,890.24

1,016.50

3/26/2021 11:40:19 AM Page 2 of 2



Permit No:				
☐ Underground ☐ Aerial		☐ Permanent Insta ☐ Temporary Insta		
agrees to comply with the fo	llowing permit require med necessary to pr	ements. Compliance shall to omote public health, safety	er and sewer utilities. The apple determined by the sole disc and general welfare. These ior to installation.	
APPLICANT NAME:				
STREET ADDRESS:				
CITY:		STATE:	ZIP:	
PHONE:	FAX:	CONTACT PER	RSON:	
TYPE OF WORK:				

1 LOCATION PLAN

An applicant shall file a completed location plan as an attachment to this Utility Permit Application. The location plan shall set forth the location of the proposed line on the secondary road system and include a description of the proposed installation.

2. WRITTEN NOTICE

At least five (5) working days prior to the proposed installation, an applicant shall file with the County Engineer a written notice stating the time, date, location, and nature of the proposed installation.

3 INSPECTION

The County Engineer may provide a full-time inspector during the installation of all lines to ensure compliance with this Utility Permit. The inspector shall have the right, during reasonable hours and after showing proper identification, to enter any installation site in the discharge of the inspector's official duties, and to make any inspection or test that is reasonably necessary to protect the public health, safety, and welfare.

4. INSPECTION FEES

The applicant shall pay actual costs directly attributable to the installation inspection conducted by the County Engineer. Within thirty (30) days after completion of the installation, the County Engineer shall submit a statement for inspection services rendered. The applicant agrees to reimburse the county within thirty (30) days of billing.

5. REQUIREMENTS

The installation inspector shall assure that the following requirements have been met:

- A. Construction signing shall comply with the Manual on Uniform Traffic Control Devices
- B. Depth (Add additional depth if ditch has silted to the thickness of the deposited silt.) The minimum depth of cover shall be as follows:

 Telecommunications......36"
 Electric.......48"

 Gas.........48"
 Water......60"

 Sewer.........60"

- C. Minimum roadway overhead clearance for utility lines shall be 20 feet.
- D. The applicant shall use reference markers in the right-of-way (ROW) boundary to locate line and changes in alignment as required by the County Engineer. A permanent warning tape shall be placed one (1) foot above all underground utility lines.
- E. All tile line locations shall be marked with references located in the ROW line.
- F. No underground utility lines shall cross over a crossroad drainage structure without approval from the County Engineer.
- G. Residents along the utility route shall have uninterrupted access to the public roads. An all weather access shall be maintained for residents adjacent to the project.
- H. After construction, granular surfacing shall be added to the road by the applicant to restore the road to its original condition. After surfacing has been applied, the road surface shall be reviewed by the County Engineer once the road has been saturated, to determine if additional surfacing on the roadway by the applicant is necessary.
- All damaged areas within the ROW shall be repaired and restored to at least their former condition by the
 applicant or the cost of any repair work caused to be performed by the county will be assessed against
 the applicant.
- J. Areas disturbed during construction which present an erosion problem shall be solved by the applicant in a manner approved by the County Engineer.
- K. All trenches, excavations, and utilities that are knifed shall be properly tamped.
- L. All utilities shall be located between the bottom of the backslope and the bottom of the foreslope, unless otherwise approved in writing by the County Engineer prior to installation.
- M. Road crossing shall be bored. The depth below the road surface shall match the minimum depth of cover for the respective utility.

6. NON-CONFORMING WORK

The County Engineer may halt the installation at any time if the applicant's work does not meet the requirements set forth in this Utility Permit Application.

7. COUNTY INFRACTION

Violation of this permit is a county infraction under Iowa Code Section 331.307, punishable by a civil penalty of \$100 for each violation. Each day that a violation occurs or is permitted to exist by the applicant constitutes a separate offense.

8. HOLD HARMLESS

The utility company shall save this county harmless of any damages resulting from the applicant's operations. A copy of a certificate of insurance naming this county as an additional insured for the permit work shall be filed in the County Engineer's Office prior to installation. The minimum limits of liability under the insurance policy shall be \$1,000,000.

9. PERMIT REQUIRED

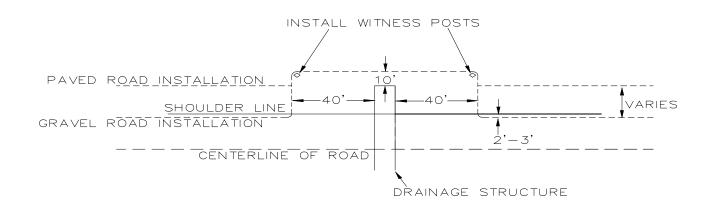
No applicant shall install any lines unless such applicant has obtained a Utility Permit from the County Engineer and has agreed in writing that said installation will comply with all ordinances and requirements of the county for such work. Applicants agree to hold the county free from liability for all damage to applicant's property which occurs proximately as a result of the applicant's failure to comply with said ordinances or requirements.

10. RELOCATION

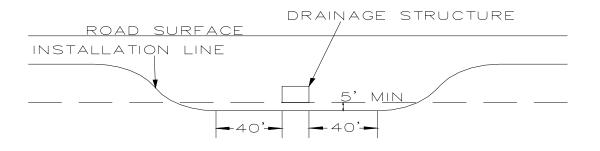
The applicant shall, at any time subsequent to installation of utility lines, at the applicant's own expense, relocate or remove such lines as may become necessary to conform to new grades, alignment or widening of ROW resulting from maintenance or construction operations for highway improvements.

DATE:	COMPANY:
SIGNATURE: Filled out online	
RECOMMENDED FOR APPROVAL	L:
DATE:	COUNTY ENGINEER
	COUNTY ENGINEER
APPROVAL:	
DATE:	CHAIRMAN BOARD OF SUPERVISORS

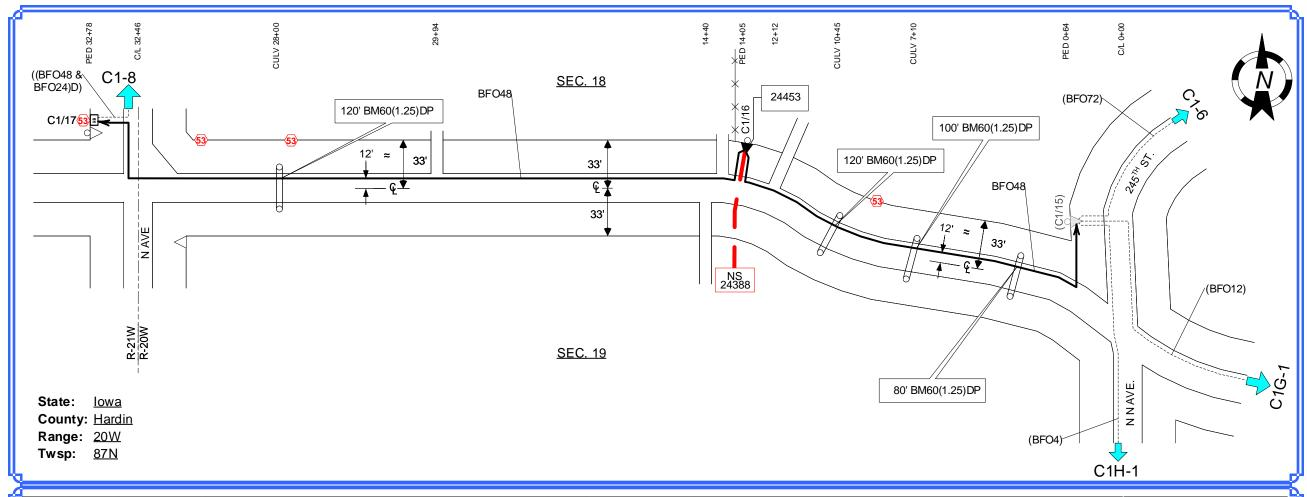
NON-BORED INSTALLATION DETAIL



BORED INSTALLATION DETAIL



January 2012



From	То	PType	Units	Feet	BA	BM	1	Н	0	NID	Remarks	As Staked
(C1/15)	C1/16	BDO8A	BFO 48	1416	3	2(5/8)(8)	1	1	1			
	C1/16					53	1					Heart Of Iowa Communicat
	C1/16					60(1.25)DP	80					Name: <u>C1-7</u>
	C1/16					60(1.25)DP	100					WO : <u>2016-01</u>
	C1/16					60(1.25)DP	120					Exch: <u>Eldora</u>
												Route: <u>C1</u>
C1/16	C1/17	BHF(30x48x36)T	BFO 48	1944		2(5/8)(8)	1					ROW: Public & Private
	C1/17					53	3					
	C1/17					60(1.25)DP	120					Staked By: RLB Date: 9/
												Revised By: — Date:
C1/16	24453		SEBF 4	222		2(5/8)(8)	1	1	1	(6)		Revised By:
	24453					83	1					Tabbed By: — Date:
												Drawing Not to Scale
												Sheet 7 of 1

PROJECT NUMBER:L-CO42(9040)--73-42

APRI

DATE ETTING

 Ω

SECTION 404 PERMIT AND CONDITIONS

CONSTRUCT THIS PROJECT ACCORDING TO THE REQUIREMENTS OF U.S. ARMY CORPS OF ENGINEERS NATIONWIDE PERMIT NO. 14, PERMIT NO. CEMVR-RD-W-2020-1556. A COPY OF THIS PERMIT IS AVAILABLE FROM THE IOWA DOT WEBSITE (http://www.envpermits.iowadot.gov/). THE U.S. ARMY CORPS OF ENGINEERS RESERVES THE RIGHT TO VISIT THE SITE WITHOUT PRIOR NOTICE.

> AN IOWA DNR ELOODPLAIN CONSTRUCTION PERMIT IS NOT REQUIRED FOR THIS PROJECT.

		UTILITY CONTACTS	
[UTILITY	CONTACT	PHONE #
	PHONE	MEDIACOM - BRIAN KADNER	845-544-9656
	OVERHEAD ELECTRIC	MIDLAND POWER COOPERATIVE - BRUCE KEENEY	515-386-4111
	FIBER	HEART OF IOWA COMM JAY DUNCAN	641-486-2211
	GAS	ALLIANT ENERGY - FIELD ENGINEER	1-800-255-4268
	WATER	IOWA REGIONAL UTILITY - SANDY SPANGENBURG	319-824-5920

IOWA DEPARTMENT OF TRANSPORTATION

HIGHWAY DIVISION PLANS OF PROPOSED IMPROVEMENT ON THE

FARM TO MARKET SYSTEM HARDIN COUNTY

RCB CULVERT REPLACEMENT - TWIN BOX ON X Ave, OVER PINE CREEK, FROM IA HWY 175 N 2 MILES S3-T87-R19

REFER TO THE PROPOSAL FORM FOR LIST OF APPLICABLE SPECIFICATIONS.

PROJECT TRAFFIC CONTROL PLAN

THIS ROAD WILL BE CLOSED TO THROUGH TRAFFIC DURING CONSTRUCTION. LOCAL TRAFFIC TO ADJACENT PROPERTIES WILL BE MAINTAINED. ALL BARICADES, SIGNS, AND SAFETY CLOSURES SHALL BE FURNISHED, PLACED, AND MAINTAINED BY THE CONTRACTOR TRAFFIC WILL BE MAINTAINED ON A DETOUR ROUTE. HARDIN COUNTY WILL PROVIDE MAINTAIN, AND REMOVE DETOUR ROUTE.

TRAFFIC CONTROL DEVICES, PROCEDURES, LAYOUTS, SIGNING, AND PAVEMENT MARKINGS INSTALLED WITHIN THE LIMITS OF THIS PROJECT SHALL CONFORM TO THE "MANUAL ON UNIFORM TAFFIC CONTROL DEVICES FOR STREETS AND HIGHWAYS" AS ADOPTED BY THE DEPARTMENT PER 761 OF THE IOWA ADMINISTRATIVE CODE (IAC) CHAPTER 130.

DRAWING APPROVAL

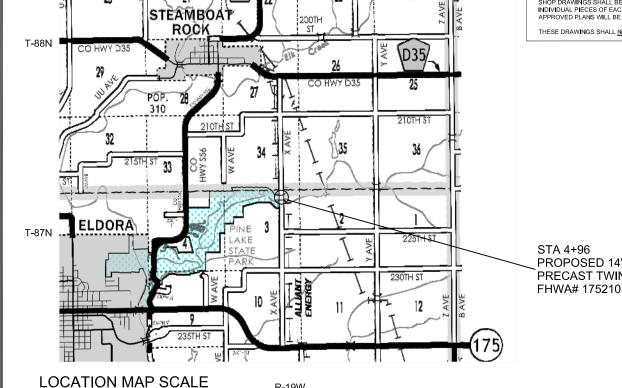
ALL SHOP DRAWINGS AND FALSEWORK DRAWINGS THAT REQUIRE APPROVAL SHALL BE SUBMITTED TO AND SIGNED BY A LICENSED ENGINEER. THE APPROVED DRAWINGS SHALL THEN BE SUBMITTED TO HARDIN COUNTY ENGINEERS OFFICE, FOR REVIEW AND APPROVAL.

ADDRESS: 708 16TH ST. ELDORA, IA 50627

TELEPHONE: 641.858.5058 FAX: 641 858 3182

SHOP DRAWINGS SHALL BE INDEPENDENT DRAWINGS WITH ADEQUATE DIMENSIONING FOR FABRICATION OF INDIVIDUAL PIECES OF EACH COMPONENT. PHOTOCOPIES OF PLAN DRAWINGS AND NON-CONTRACTOR APPROVED PLANS WILL BE REJECTED.

THESE DRAWINGS SHALL <u>NOT</u> BE SENT TO IOWA D.O.T. OFFICE OF BRIDGES AND STRUCTURES.



0.5 1.0 1.5 2.0

MILES

TOLL FREE CALL - BEFORE - YOU - DIG PROPOSED 14' X 12' X 42' PRECAST TWIN RCB CULVERT

IOWA ONE CALL 800 / 292-8989

	INDEX OF SHEETS						
NO.	DESCRIPTION						
1	TITLE SHEET						
2	ESTIMATE OF QUANTITIES AND REFERENCE						
	NOTES						
3	SITUATION PLAN AND LONGITUDINAL SECTION						
4	PLAN AND PROFILE						
5 - 7	CROSS SECTIONS						
8	TABULATIONS						

	MILEAGE SUMMARY		
٧.	LOCATION	LIN.FT.	MILES
	STA 3+00 - 7+00 CULVERT AT STA. 4+96	300	0.057
	TOTAL PROJECT		0.057

STANDARD ROAD PLANS								
THE FOLLOWING STANDARD PLANS SHALL BE CONSIDERED APPLICABLE TO CONSTRUCTION WORK ON THIS PROJECT.								
IDENTIFICATION DATE		IDENTIFICATION	DATE	IDENTIFICATION	DATE			
EC-201	04-20-21	TC-252	04-21-20					
EC-204	04-20-21							
EW-101	10-17-17							
EW-102	10-20-15							
EW-401	10-20-15							
EW-402	04-18-17							

SINGLE PRECAST RCB CULVERT STANDARDS

THE FOLL	OWING BRIDGE STANDARDS SH	ALL BE CONSIDERE	D APPL I CABLE TO COI	NSTRUCTION WORK ON THIS P	ROJECT.
STANDARD	STANDARD DATE ISSUED		STANDARD	DATE ISSUED	LATEST REVISION
PRCB G2-20	DEC. 2020	-			
PRCB 14-20					
PES 3-20-T1					
PES 4-20-T1	DEC. 2020	-			
PES 10-20-T3	DEC. 2020	-			
PWH 0-3-20	DEC. 2020	-			
PWH 0-4-20	DEC. 2020	-			
PWH 0-6-20	DEC. 2020	-			

BJ Hoffman	Chairperson	
Lance Granzow		
Renee McClellan		
	Approved Board of Supervisors	
		_

hereby certify that this engineering document was prepared by me or under my direct personal supervision and that I am a duly icensed Professional Engineer under the laws of the State of low **TAYLOR CASEY** Signature **ROLL TAYLOR CASEY ROLL** 23210

> My license renewal date is: December 31, 2021 Pages or sheets covered by this seal: Sheets 1 thru 8

2017 AADT 50 V.P.D.

ESTIMATED QUANTITIES					
ITEM NO.	ITEM CODE	ITEM	UNIT	TOTAL	AS BUILT
1	2102-0425070	SPECIAL BACKFILL	TON	438.90	
2	2102-2710070	EXCAVATION, CLASS 10, ROADWAY AND BORROW	CY	2198.90	
3	2104-2710020	EXCAVATION, CL 10, CHANNEL	CY	82.00	
4	2105-8425015	TOPSOIL, STRIP, SALVAGE AND SPREAD	CY	338.00	
5	2312-8260051	GRANULAR SURFACING ON ROAD, CLASS A CRUSHED STONE	TON	784.00	
6	2401-6745625	REMOVAL OF EXISTING BRIDGE	LS	1.00	
7	2402-2720000	EXCAVATION, CL 20	CY	563.00	
8	2402-2725005	FOUNDATION TREATMENT MATERIAL	TON	146.00	
9	2418-0000010	TEMPORARY STREAM DIVERSION	EACH	1.00	
10	2507-3250005	ENGINEERING FABRIC	SY	149.00	
11	2507-6800061	REVETMENT, CLASS E	TON	70.30	
12	2528-2518000	SAFETY CLOSURE	EACH	4.00	
13	2528-8445110	TRAFFIC CONTROL	LS	1.00	
14	2533-4980005	MOBILIZATION	LS	1.00	
15	2599-9999005	PRECAST CONCRETE BOX CULVERT STRAIGHT END SECTION, 14FT.X12FT.	EACH	4.00	
16	2599-9999009	PRECAST CONCRETE BOX CULVERT 14FT. X 12FT.	LF	84.00	
17	2599-9999014	GRID TIED CONCRETE BLOCK MAT	SF	744.00	
18	2601-2634100	MULCHING	ACRE	0.63	
19	2601-2636043	SEEDING AND FERTILIZING (RURAL)	ACRE	0.63	
20	2602-0000020	SILT FENCE	LF	273.00	
21	2602-0000101	MAINTENANCE OF SILT FENCE OR SILT FENCE FOR DITCH CHECK	LF	273.00	
22	2602-0000312	PERIMETER AND SLOPE SEDIMENT CONTROL DEVICE, 12 IN. DIA.	LF	820.00	
23	2602-0010010	MOBILIZATION, EROSION CONTROL	EACH	2.00	
24	2602-0010020	MOBILIZATION, EMERGENCY EROSION CONTROL	EACH	1.00	

GENERAL NOTES

ACCESS SHALL BE MAINTAINED TO INDIVIDUAL PROPERTIES DURING CONSTRUCTION. THIS WORK SHALL BE CONSIDERED INCIDENTAL TO THE PROJECT. NATIVE GRASS SEEDING, FERTILIZING, MULCHING AND PERIMETER AND SLOPE SEDIMENT CONTROL INSTALATION SHALL BE DONE BY HARDIN COUNTY THE ENGINEER SHALL BE RESPONSIBLE FOR THE CONSTRUCTION SURVEY. THE CONTRACTOR IS RESPONSIBLE FOR CONDUCTING AN INDEPENDENT CHECK OF ALL CONSTRUCTION STAKES PLACED FOR THE PROJECT. THIS INDEPENDENT CHECK SHALL BE SUFFICIENT TO UNDERSTAND THE PLACEMENT AND INTENT OF THE STAKES.

THE CONTRACTOR IS ENCOURAGED TO TAKE FULL ADVANTAGE OF SPECIFICATION 1105.14 - VALUE ENGINEERING INCENTIVE PROPOSAL COUNTY CULVERT STANDARDS ARE AVAILABLE FROM THE IOWA DEPARTMENT OF TRANSPORTATION AT www.iowadot.gov/erl/current/CS/Navigation/PRCB-LRFD.htm ANY TEMPORARY STREAM CROSSINGS SHALL INCLUDE ENOUGH CULVERTS TO ACCOMMODATE LOW FLOWS AND MUST BE REMOVED AFTER COMPLETION OF WORK ON THIS PROJECT. TEMPORARY STREAM CROSSINGS SHALL BE CONSTRUCTED IN ACCORDANCE WITH STANDARD ROAD PLAN EW-401. THE COST OF INSTALLATION, MAINTENANCE, AND REMOVAL OF TEMPORARY CROSSINGS, INCLUDING CULVERTS, SHALL BE INCLUDED IN THE PRICE BID FOR

"MOBILIZATION." FAINT LINES ON PLANS INDICATE EXISTING STRUCTURE.

UTILITY COMPANIES AND MUNICIPALITIES WHOSE FACILITIES ARE SHOWN ON THE PLANS OR KNOWN TO BE WITHIN THE CONSTRUCTION LIMITS SHALL BE NOTIFIED BY THE CONTRACTOR OF THE CONSTRUCTION STARTING DATE.

THE PRECAST R.C.B. CULVERT SECTIONS ARE DESIGNED FOR HL-93 LIVE LOAD AND EARTH FILLS OF 2-10 FEET.
THE PRECAST R.C.B. BARREL AND END SECTIONS SHALL CONFORM TO IOWA D.O.T. SINGLE PRECAST R.C.B. CULVERT STANDARDS. AT THE CONTRACTOR'S OPTION, PRECAST BARREL SECTIONS MAY CONFORM TO ASTM C1577.

EXCESS CLASS 20 EXCAVATION MATERIAL SUITABLE FOR BACKFILLING SHALL BE STOCKPILED AT THE CONSTRUCTION SITE, AS DIRECTED BY THE ENGINEER. CLASS 20 EXCAVATION MATERIAL UNSUITABLE FOR BACKFILLING SHALL BE DISPOSED OF IN A MANNER THAT WILL LEAVE THE SITE IN A NEAT CONDITION. THE LENGTH IN LINEAR FEET OF PRECAST REINFORCED CONCRETE BOX CULVERT WILL BE BASED ON THE PLAN QUANTITY. FOR THE NUMBER OF LINEAR FEET GIVEN

ON THE PLAN, THE CONTRACTOR WILL BE PAID THE CONTRACT UNIT PRICE PER LINEAR FOOT. THE PAYMENT SHALL BE FULL COMPENSATION FOR FURNISHING ALL MATERIAL, LABOR AND EQUIPMENT NECESSARY TO COMPLETE THE WORK EXCEPT FOR BID ITEMS "PRECAST CONCRETE BOX CULVERT STRAIGHT END SECTION", "CLASS 20 EXCAVATION", "CLASS E REVETMENT", AND "FOUNDATION TREATMENT MATERIAL". FOR EACH PRECAST CONCRETE BOX CULVERT STRAIGHT END SECTION. INSTALLED THE CONTRACTOR WILL BE PAID THE CONTRACT PRICE PER. EACH. THE PAYMENT

SHALL BE FULL COMPENSATION FOR FURNISHING ALL MATERIAL (INCLUDING LINTEL BEAMS AND CURTAIN WALLS), LABOR AND EQUIPMENT NECESSARY TO COMPLETE THE WORK EXCEPT FOR BID ITEMS "PRECAST CONCRETE BOX CULVERT", "CLASS 20 EXCAVATION", "CLASS E REVETMENT", AND "FOUNDATION TREATMENT MATERIAL" THE CURTAIN WALL AND THE TYPE 3 LINTEL BEAM OR TYPE 1 PARAPET SHALL BE PRECAST. THE CONTRACTOR SHALL FURNISH AND INSTALL CULVERT TIES FOR ALL JOINTS. THE MAIN SECTION JOINTS WILL HAVE ONE TIE ON EACH SIDE OF THE BARREL AND THE LAST BARREL SECTION WILL BE ATTACHED TO THE END SECTIONS WITH TWO

TIES PER SIDE. THE END SECTION JOINTS WILL HAVE TWO TIES PER SIDE. CULVERT TIES SHALL BE INCLUDED IN THE COST FOR PRECAST CONCRETE BOX CULVERT. TIE RODS WILL BE 1 INCH DIAMETER STEEL AND SHALL MEET REQUIREMENTS OF ASTM A709 GRADE 36 OR EQUAL

CULVERT TIE ASSEMBLIES SHALL BE GALVANIZED AFTER FABRICATION.

THE LIMITS FOR EXCAVATION FOR THE PRECAST CONCRETE BOX CULVERT SHALL BE AS SHOWN ON THE "GRANULAR BEDDING DETAIL".

A MINIMUM OF 12 INCHES OF GRANULAR MATERIAL MEETING THE GRADATION REQUIREMENTS OF SECTION 4120 AND 4122 OF THE CURRENT STANDARD SPECIFICATIONS SHALL BE USED AS BEDDING FOR THE PRECAST BOX CULVERT. THE BEDDING SHALL BE SHAPED TO A FLAT BASE USING A TEMPLATE. 6 INCHES OF GRANULAR BEDDING SHALL BE BID AS MACADAM STONE BASE AND 6 INCHES AS FOUNDATION TREATMENT MATERIAL

THE CONTRACTOR SHALL SUBMIT DETAILS OF THE PROPOSED PRECAST CONCRETE BOX SECTIONS FOR ALL PROJECTS. THE DETAILS SHALL INCLUDE THE FOLLOWING INFORMATION AS FOUND ON THE "SUBMITTAL SHOP DRAWING" STANDARD SHEET:

- A SITUATION PLAN DRAWING SHOWING THE BACK TO BACK PARAPET DIMENSION FOR THE LINE OF THE CULVERT SECTIONS.
- DIMENSION THE NUMBER OF PRECAST SECTIONS AND SECTION LENGTHS.
- A DETAIL OF THE PRECAST BARREL SECTIONS SHOWING A CROSS SECTION VIEW OF THE SECTION, STEEL LOCATIONS, DIMENSIONS, ETC.
- A DETAIL OF THE PRECAST CONCRETE CULVERT END SECTION SHOWING A CROSS SECTION VIEW OF THE SECTIONS, STEEL LOCATIONS, DIMENSIONS, ETC. SIMILAR TO THE END SECTION DETAILS SHOWN IN THE IDOT STANDARDS.

THE CONTRACTOR SHALL PROVIDE ALL INFORMATION SHOWN ON THE SUBMITTAL SHOP DRAWING SHEET REGARDLESS OF WHICH PRECAST CONCRETE BOX OPTION IS SELECTED.

APPROVAL OF DETAILS IS NOT REQUIRED FOR PROJECTS CONFORMING TO "ASTM C1577" AND "IDOT STANDARDS" PRECAST CONCRETE BOX OPTIONS WITH END SECTIONS CONFORMING TO "IDOT STANDARDS." HOWEVER. THE DETAILS SHALL BE RECEIVED BY THE HARDIN COUNTY ENGINEER'S OFFICE PRIOR TO THE START OF

APPROVAL OF DETAILS IS REQUIRED FOR "NONSTANDARD" PRECAST CONCRETE BOX OPTIONS AND "NONSTANDARD" END SECTION OPTIONS. BOXES AND END SECTIONS REQUIRING OPENINGS OR ATTACHMENTS SHALL BE CONSIDERED NONSTANDARD. THE CONTRACTOR SHALL ALLOW THIRTY WORKING DAYS FOR THE ENGINEER'S REVIEW PRIOR TO THE START OF FABRICATION.

DETAILS REQUIRING APPROVAL SHALL BE DESIGNED AND SEALED BY A PROFESSIONAL ENGINEER CURRENTLY REGISTERED IN THE STATE OF IOWA. BOXCAR SOFTWARE VERSION 3.1 OR LATER, OR OTHER EQUIVALENT SOFTWARE, CAN BE USED TO DESIGN THE PRECAST CONCRETE BOX CULVERT BARREL SECTIONS; PROVIDING THE ANALYSIS MEETS THE MINIMUM REQUIREMENTS ESTABLISHED FOR THE IDOT STANDARDS AS FOUND IN THE IDOT BRIDGE DESIGN MANUAL. THE MINIMUM REQUIREMENTS INCLUDE REINFORCEMENT CLEARANCE REQUIREMENTS USED IN THE "IDOT STANDARDS."

ALL DIMENSIONS AND DETAILS SHOWN ON THESE PLANS PERTINENT TO NEW CONSTRUCTION SHALL BE VERIFIED IN THE FIELD BY THE CONTRACTOR BEFORE

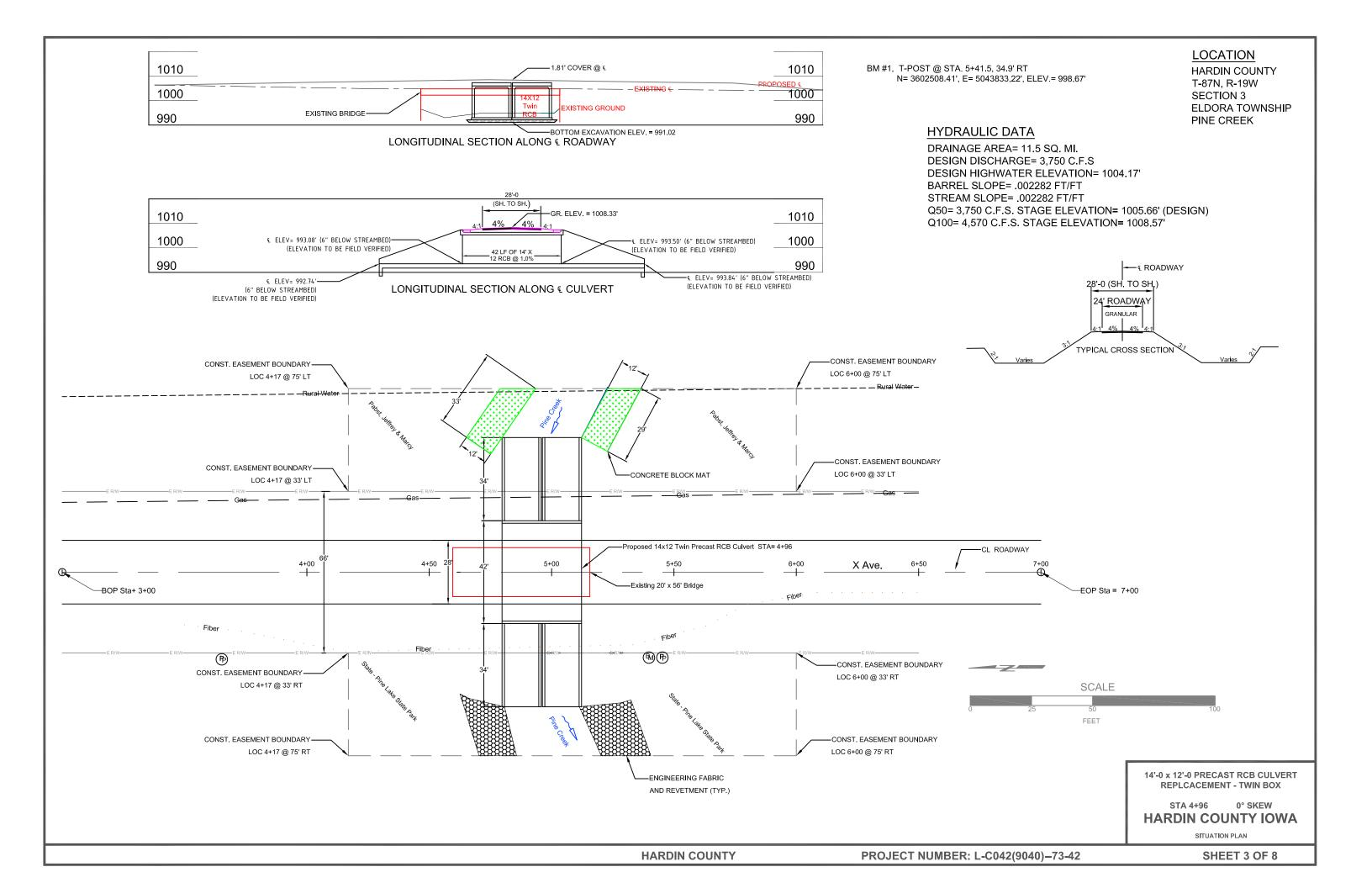
ESTIMATE REFERENCE INFORMATION

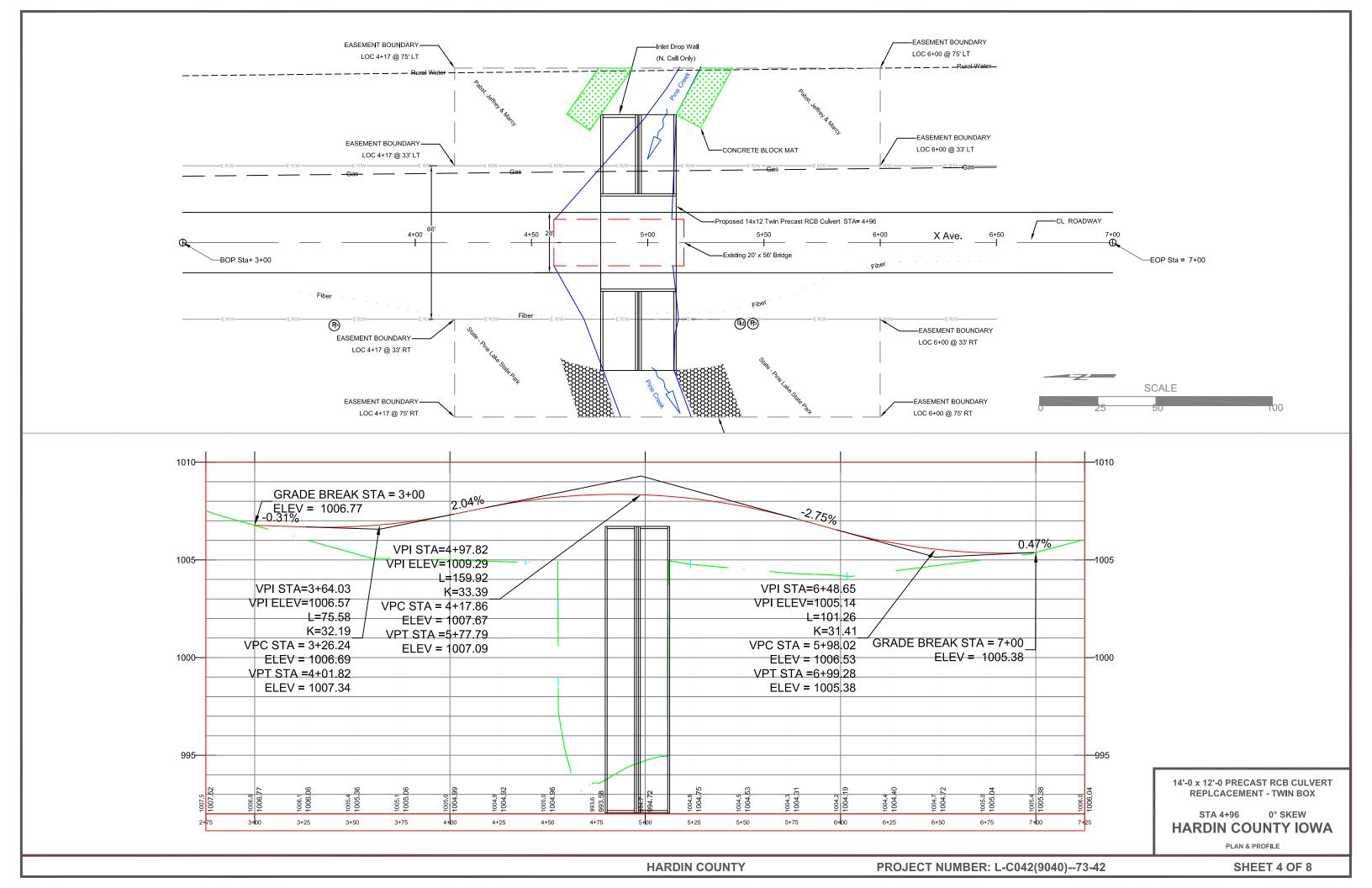
- SHALL BE USED AS BACKFILL OVER AND AROUND CULVERT AS SHOWN ON GRANULAR BEDDING AND BACKFILL DETAIL ON SHEET 8. MATERIAL SHALL MEET THE REQUIREMENTS OF SECTION 4132.03 OF THE CURRENT STANDARD SPECIFICATIONS.
- CONSISTS OF WORK NECESSARY TO BRING ROADWAY TO PROPOSED GRADE. THE QUANTITY DOES NOT TAKE INTO CONSIDERATION SHRINKAGE. PAY QUANTITY WILL BE PLAN QUANTITY ADJUSTED FOR OBVIOUS ERRORS, PLAN REVISIONS OR CHANGE ORDERS
- INCLUDES THE COST TO CLEAR THE CHANNEL TO THE SHAPE, DEPTH AND EXTENT FOR PLACEMENT OF REVETMENT IN THE CHANNEL AS SHOWN ON THE SITUATION PLAN AND EXCAVATION NECESSARY TO CONSTRUCT CURTAIN WALL. SUITABLE CHANNEL EXCAVATION MATERIAL MAY BE USED AS BACKFILL. UNSUITABLE OR EXCESS MATERIAL MAY BE WASTED ON SITE AS DIRECTED BY THE ENGINEER. IT IS ANTICIPATED THAT ADDITIONAL FILL WILL BE REQUIRED ON THIS PROJECT. PAY QUANTITY SHALL BE PLAN QUANTITY.
- QUANTITY PERTAINS TO WORK WITHIN THE PROJECT LIMITS, TOPSOIL SHALL BE STRIPPED FROM WITHIN THE PROJECT LIMITS AND SPREAD UNIFORMLY (MIN. 4" DEPTH) OVER ALL AREAS THAT ARE NOT COVERED BY PAVEMENT OR GRANULAR MATERIAL. PAY QUANTITY SHALL BE PLAN QUANTITY.
- PAYMENT IS FULL COMPENSATION FOR FURNISHING, PREPARING, HANDLING, TRANSPORTING, DEPOSITING AND COMPACTING THE MATERIAL ON THE ROAD A MINIMUM OF TWO, 6-INCH LIFTS FOR A TOTAL OF 12-INCH DEPTH OF MATERIAL. SEE TYPICAL SECTION ON SHEET 3.
- THE LUMP SUM BID FOR "REMOVAL OF EXISTING BRIDGE" INCLUDES THE REMOVAL AND DISPOSAL OF A 22' X 58' PRESTRESSED CONCRETE BEAM BRIDGE. THE EXISTING BRIDGE WAS BUILT IN 1959. ALL REMOVED SALVAGEABLE AND UNSALVAGEABLE MATERIAL SHALL BECOME THE PROPERTY OF THE CONTRACTOR AND SHALL BE REMOVED FROM SITE BY THE CONTRACTOR, NO ASBESTOS CONTAINING MATERIALS WERE FOUND ON THIS BRIDGE. LEAD CONCENTRATE WAS FOUND IN THE SILVER PAINT LOCATED ON THE BRIDGE GUARDRAILS WITH THE AMOUNT OF 10% BY WEIGHT. A COMPLETE REPORT OF MATERIAL TESTED CAN BE OBTAINED FROM THE HARDIN COUNTY ENGINEERS OFFICE. IF MATERIALS SUSPECTED OF CONTAINING ASBESTOS OR ADDITIONAL LEAD ARE DISCOVERED DURING DEMOLITION OF THE BRIDGE, WORK SHALL BE STOPPED IMMEDIATELY AND THE ENGINEER NOTIFIED.
- INCLUDES ALL LABOR, EQUIPMENT AND INCIDENTALS REQUIRED FOR THE EXCAVATION RELATING TO CULVERT CONSTRUCTION. THE QUANTITY SHOWN IS BASED ON EXISTING UNDISTURBED CONDITIONS, QUANTITY INCLUDES THE COST OF USING SUITABLE MATERIAL FOR CONSTRUCTION ELSEWHERE ON THIS PROJECT, UNSUITABLE OR EXCESS MATERIAL MAY BE WASTED ON SITE AS DIRECTED BY THE ENGINEER. PAY QUANTITY SHALL BE PLAN QUANTITY.
- REFER TO DETAIL ON SHEET 8. USE AGGREGATE THAT MEETS THE REQUIREMENTS OF SECTION 4122 FOR MACADAM CRUSHED STONE. INCLUDES MATERIAL TO IMPROVE WET AND MUDDY CONDITIONS ALONG THE BOTTOM OF THE EXCAVATION. QUANTITY IS BASED ON A 6 INCH THICKNESS AND SHALL BE THOROUGHLY TAMPED WITH MECHANICAL TAMPERS. DEWATTERING SHALL BE INCIDENTAL TO THIS BID ITEM.
- SHALL BE CONSTRUCTED ACCORDING TO ROAD STANDARD EW-402.
- INCLUDES COSTS OF 6 INCHES OF BEDDING MATERIAL UNDER THE CULVERT. THE ACTUAL THICKNESS SHALL BE DETERMINED BY THE ENGINEER BASED ON SITE CONDITIONS AT THE TIME OF CONSTRUCTION. AGGREGATE SHALL MEET THE GRADATION REQUIREMENT OF SECTION 4120.04 OF THE CURRENT STANDARD SPECIFICATIONS.
- REVETMENT IS TO BE PLACED AT A THICKNESS OF 1'-6". SEE SITUATION PLAN, SHEET 3 FOR LIMITS. THE UNIT PRICE BID FOR "REVETMENT, CLASS E" SHALL INCLUDE COST OF LABOR, EQUIPMENT, AND MATERIALS REQUIRED TO PLACE CLASS E REVETMENT ON CHANNEL BANKS IN ACCORDANCE WITH SECTION 2507 OF THE CURRENT STANDARD SPECIFICATIONS.
- SEE TABULATION, SHEET 8 AND STANDARD ROAD PLAN TC-252
- SEE SHEET 1 FOR TRAFFIC CONTROL PLAN.
- ENGINEERING FABRIC SHALL BE PLACED UNDER ALL CLASS E REVETMENT. IF THE FABRIC IS LAPPED, THE LAPS SHALL BE A MINIMUM OF 2 FEET IN
- 15-16 SEE SHEET 8 FOR THE PRECAST BOX CULVERT BEDDING DETAIL. INCLUDES ALL MATERIAL AND LABOR ASSOCIATED WITH PROVIDING AND INSTALLING PRECAST BOX CULVERT. METHOD OF MEASUREMENT AND BASIS OF PAYMENT SHALL BE PLAN QUANTITY.
- SEE SPECIAL PROVISION SP-21-9040 FOR DETAILS.
- 20 22 SEE TABULATIONS, SHEET 8.

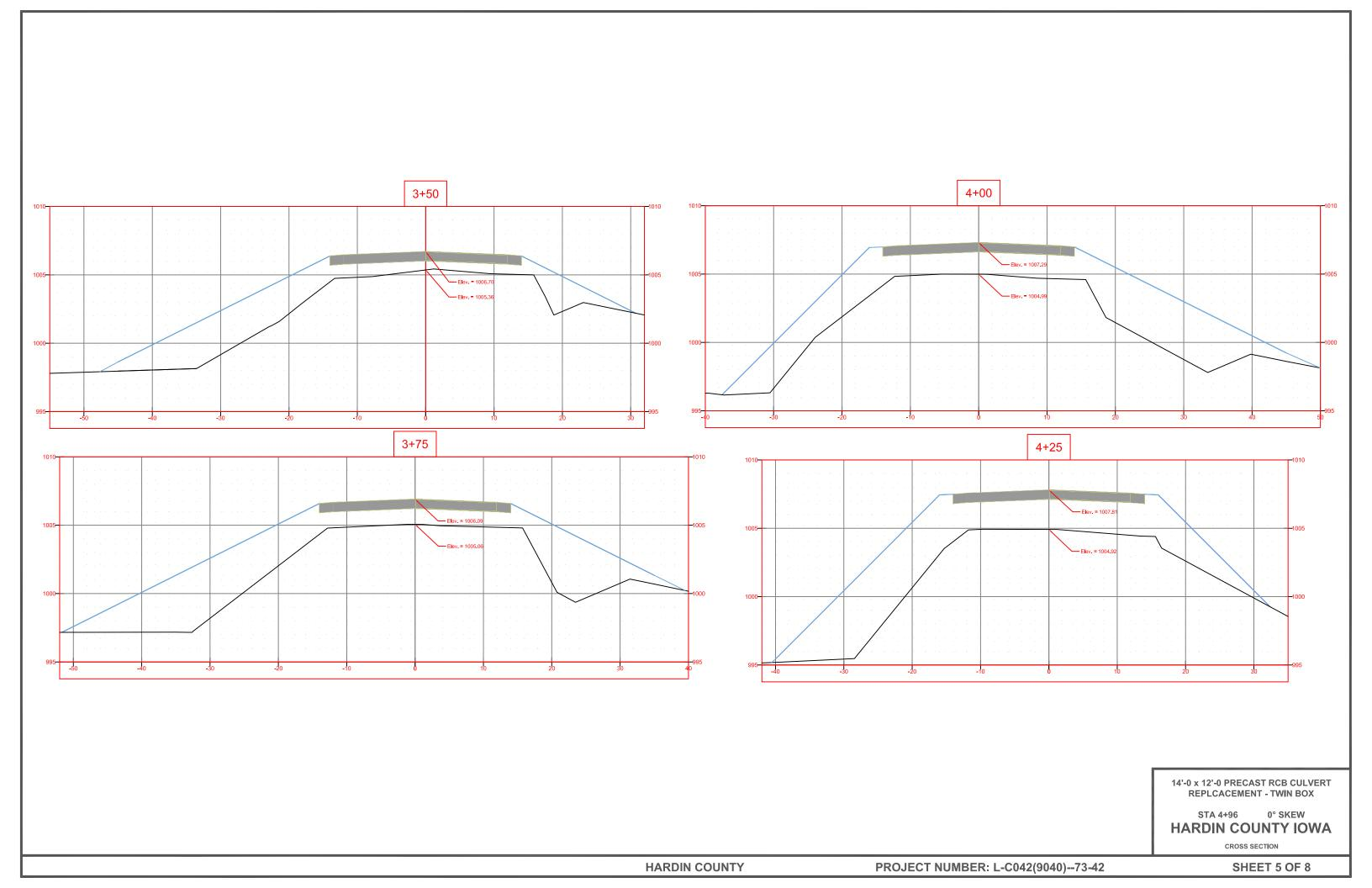
14'-0 x 12'-0 PRECAST RCB CULVERT **REPLACEMENT - TWIN BOX**

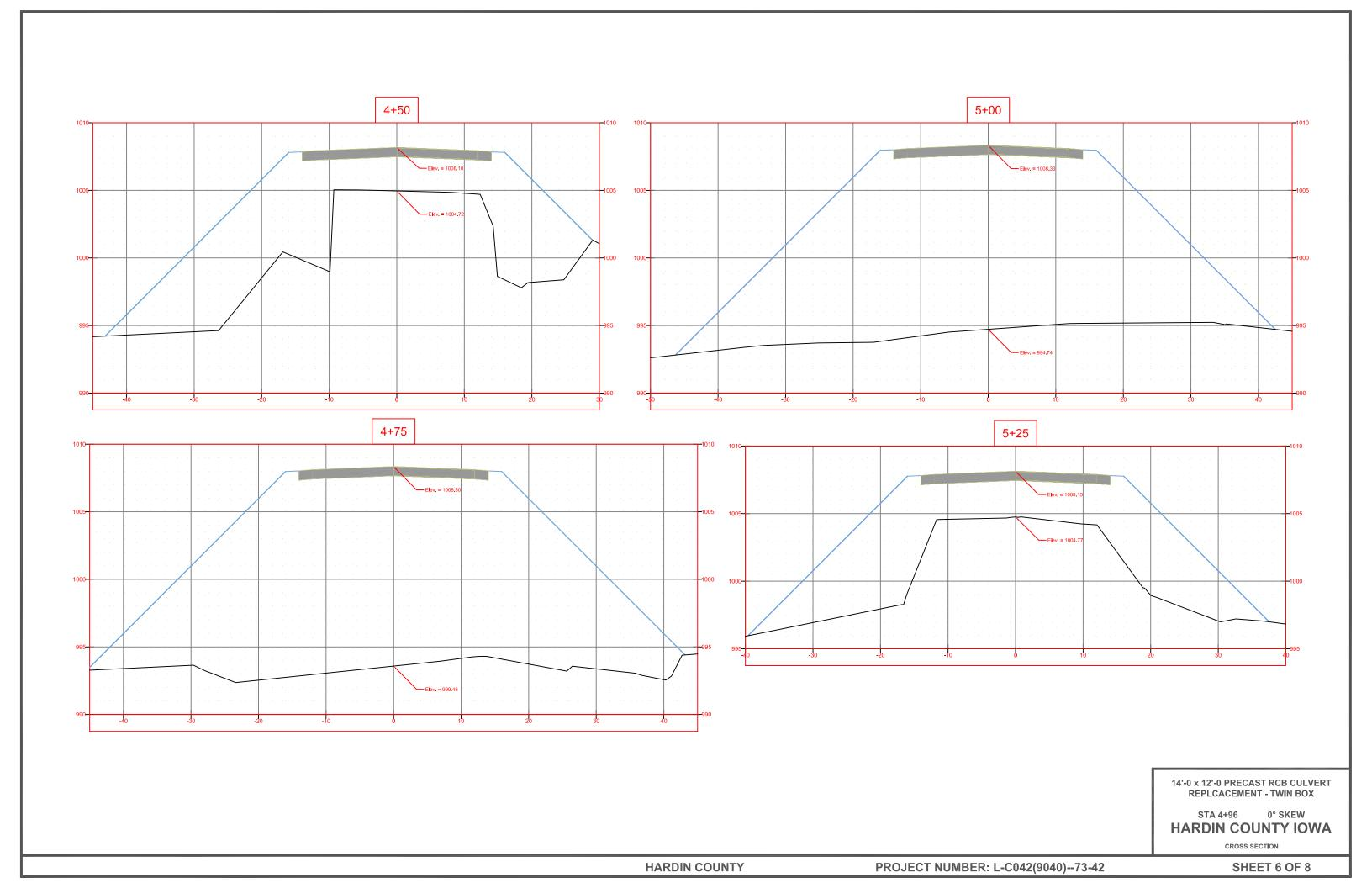
STA 4+96 0° SKEW HARDIN COUNTY IOWA

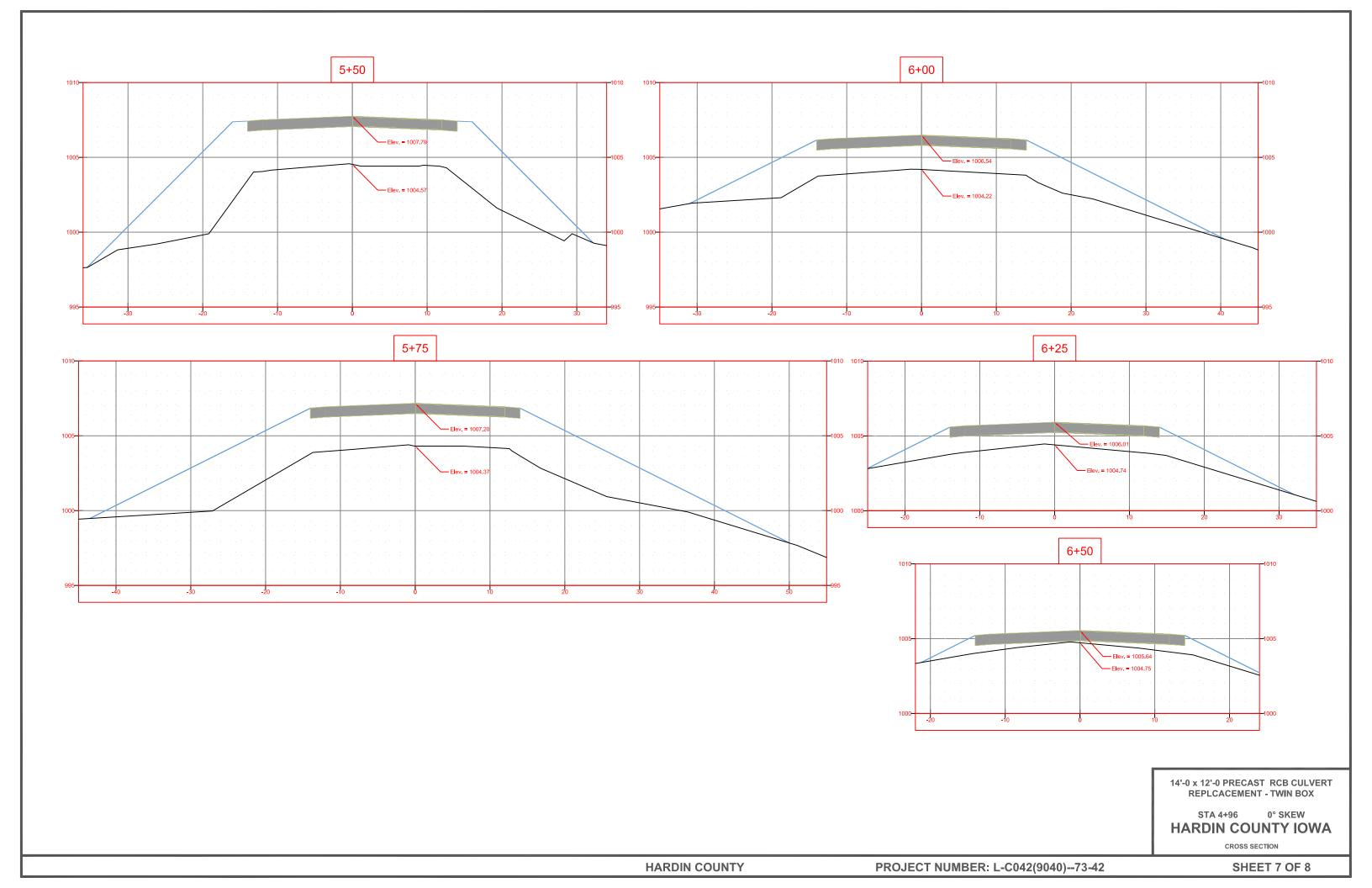
ESTIMATE OF QUANTITIES & REFERENCES

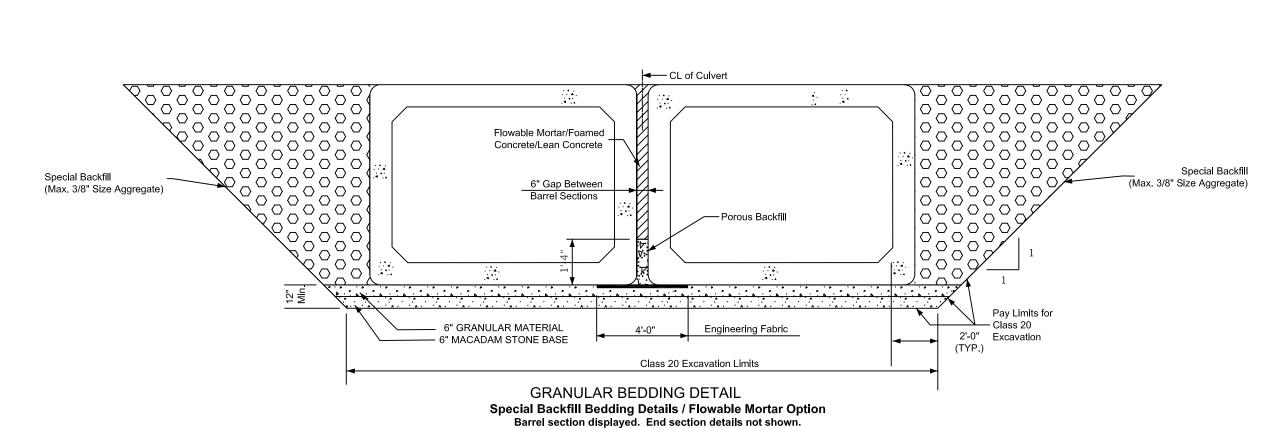












The porous backfill shall also be placed between the barrel walls as shown on the special backfill bedding detail. Porous backfill shall also be placed between apron sections up to 1'-4" from the bottom and 3'-0" short of the end of the apron of the end section. The porous backfill shall be in accordance with Section 4131, of the Standard Specifications.

Flowable mortar shall be placed on top of the porous backfill between between the culverts to the top of the barrel slabs and to a 3'-0" depth a the ends of the aprons.

			PERI	IMETER & SLOPE SE	DIMENT CONTROL D	EVICE				
	Location		Perimeter and Slope			Ditch Check				
				Length of Instal	lation	Length of I	nstallation			
Begin Station	Begin Station	End Station	End Station	Side	9 inch Dia	12 inch Dia	20 inch Dia	12 inch Dia	20 inch Dia	Remarks
			LF	LF	LF	LF	LF			
3+00.00	3+00.00	RT<				40.0		DITCH CHECK		
3+45.00	3+45.00	RT<				40.0		DITCH CHECK		
4+35.00	4+35.00	RT<				40.0		DITCH CHECK		
5+65.00	5+65.00	RT<				40.0		DITCH CHECK		
6+10.00	6+10.00	RT<				40.0		DITCH CHECK		
6+55.00	6+55.00	RT<				40.0		DITCH CHECK		
7+00.00	7+00.00	RT<				40.0		DITCH CHECK		
5+12.00	4+49.00	RT<		220.0				AROUND BOX CULVERT		
28+20.00	28+20.00	LT		60.0				AROUND REVETMENT		
18+27.00	18+27.00	RT		60.0				AROUND REVETMENT		
19+26.00	19+26.00	LT		60.0				AROUND REVETMENT		
								-		

TABULATION OF SILT FENCES						
This Data Entry Sheet fills Tab 100-17 effective 04-20-10						
11113	Location	100-17 errec				
Begin Station						
			40.0			
3+45	3+45	RT<	40.0	DITCH CHECK 20' PER SIDE		
4+35	4+35	RT<	40.0	DITCH CHECK 20' PER SIDE		
5+65	5+65	RT<	40.0	DITCH CHECK 20' PER SIDE		
6+10	6+10	RT<	40.0	DITCH CHECK 20' PER SIDE		
6+55	6+55	RT<	40.0	DITCH CHECK 20' PER SIDE		
7+00	7+00	RT<	40.0	DITCH CHECK 20' PER SIDE		

SAFETY CLOSURES						
Refer to Section 2518 of the Standard Specifications						
This Data	This Data Entry Sheet fills Tab 108-13A effective 08-01-08					
Station	Closur	е Туре	Remarks			
Station	Road Oty.	Hazard Oty.	Reliidi KS			
3+00		1	BOP			
7+00		1	EOP			
210th ST.	1		Per TC-252			
225TH ST.	1		Per TC-252			

14'-0 x 12'-0 PRECAST RCB CULVERT REPLCACEMENT - TWIN BOX

STA 4+96 0° SKEW
HARDIN COUNTY IOWA

DETAILS

HARDIN COUNTY PROJECT NUMBER: L-C042(9040)--73-42



Application For Family Farm Tax Credit

Iowa Code Chapter 425A

54-023 (03/16/17)

This application must be filed or mailed to your city or county assessor by November 1. An application filed or postmarked after November 1 will be considered as an application for the following year. Iowa assessors' addresses can be found at the Iowa State Association of Assessors Web site: www.lowa-Assessors.org.

Applicant Contact Information-Please Print
Name:
Phone Number: eMail:
Claimant: Barhite, Lance & Kelsey
Select form of ownership: Sole Proprietorship Authorized Farm Corporation Family Farm Corporation
Partnership Family Farm Limited Liability Company Authorized Limited Liability Company
Property Owners:
Name: Lance Kulsky Barkik Ownership Share: 10070 Relationship of Owners: Suf
Name: Ownership Share: Relationship of Owners:
Name: Ownership Share: Relationship of Owners:
Designated Person actively engaged in farming: The designated person must be personally involved in the production of crops or livestock on the eligible tracts on a regular, continuous and substantial basis. Relationship of designated person to owner of property:
Is the tract leased or rented under a cash or crop share agreement?
If leased, what is the relationship of the lessee to the owner of the tract?
Parcel # 892110200007
raicei# 692110200007 Legal SWINE EX TRACTS SECTO-169N-N21W Acies 35,040
When filing a valid claim, the claim will be allowed on that tract for successive years without additional filing, as long as the property is legally or equitably owned by that person or that person's spouse on July 1 of each of those successive years, and the designated person who is actively engaged in farming remains the same during these years. When the property is sold or transferred, the buyer or transferee who wishes to qualify will file for the credit. However, when the property is transferred as part of a distribution made according to chapter 598, the transferee who is the spouse retaining ownership of the property is not required to file for the credit. In the case where the owner remains the same but the person who is actively engaged in farming changes, the owner will refile for the credit. The owner must provide written notice if the person actively engaged in farming changes.
A person who fails to notify the assessor of a change in the person who is actively engaged in farming the tract for which the credit under section 425A.3 is allowed will be liable for the amount of the credit plus a penalty equal to five percent of the amount of the credit. The amounts will be collected by the county treasurer in the same manner as other property taxes along with any penalty, and paid to the lowa Department of Revenue.
I declare that, to the best of my knowledge and belief, the information provided on this claim is true, correct and complete.
Claimant Signature: Vlessy Barrier Date: X 3/5/2020
Received by: Crunic Mresch Date: 3-5-2020
Approved
Assessed Value: School Levy: Amount of Credit:



Iowa Code Chapter 425A

54-023a (12/19/19)

This application must be filed or postmarked to your city or county assessor by November 1. An application filed or postmarked after November 1 will be considered as an application for the following year. Contact information for all assessors can be found at the Iowa State Association of Assessors website: (www.iowa-assessors.org.)

Applicant Information - Please Print

Name: Breeze Hill Farm, LLC						
Applicant mailing address: 59211 - 300	+M St	t				
City: Cambridge	State:	IA	ZIP: 50046			
Phone:		Email:				
Relationship to owner:						
Select form of ownership:	Partnershi	p:	Sole Proprietorship:			
Family Farm Limited Liability	Compan	y: X	Family Farm Corporation:			
Authorized Limited Liability Property Owners	Compan	v:	Authorized Farm Corporation:]		
Name Howard Hill			Ownership Share: 100 %	6		
Property owner mailing address 59211-	3004	a st				
City: Cambridge	State:	IA	ZIP: 50046	_		
Relationship of owners: Suf						
Name: Nancy Hill			Ownership Share: 100 %	6		
Property owner mailing address 59211 - 3	30044	St				
City: <u>Cambridge</u>	State:	JA	_ ZIP: 50046	-		
Relationship of owners: 5 po use				-		
Name:			Ownership Share: %	ó		
Property owner mailing address			-			
City:	State:		ZIP:	-		
Relationship of owners:						
Designated Person actively engaged in farming: in the production of crops or livestock on the eligbasis:	The des	ignated p s on a re	person must be personally involved gular, continuous and substantial	_		
Relationship of designated person to owner of p	roperty:	Son				

Family Farm Tax Credit, page 2

If leased, what is the relationship of the lessee to the owner of the tract' Parcel number 861908200001 Legal: NW NE SEC8-T86N-R19W Parcel number 861908200002 Legal: NE NE SEC8-T86N-R19W Parcel number 861915300017	Acres	38.000 40.000 16.710
Legal: NW NE SEC8-T86N-R19W Parcel number 861908200002 Legal: NE NE SEC8-T86N-R19W	Acres	40.000
Parcel number <u>861908200002</u> Legal: <u>NE NE SEC8-T86N-R19W</u>	Acres	16.710
Parcel number <u>861908200002</u> Legal: <u>NE NE SEC8-T86N-R19W</u>	Acres	16.710
	<u>-</u>	•
	<u>-</u>	•
	Acres	
	Acres	
Legal: SW SW W OF RIVER EX TR SEC15-T86N-R19W Parcel number 861916200006	- 7.0.00	9.920
Legal: SE NE NE SEC16-T86N-R19W Parcel number 861916200008	A 0.500	34.340
	_ Acres	34.340
Legal: SE NE EX R.R. SEC16-T86N-R19W		
Parcel number 861916400002	Acres	35.110
Legal: NE SE EX R.R. SEC16-T86N-R19W		
Parcel number 861916400005	Acres	27.280
Legal: SE SE EX R.R. & EX TR SEC16-T86N-R19W		
Parcel number 861917400001	Acres	35.180
Legal: NW SE EX TRACTS SEC17-T86N-R19W	-	
Parcel number 861917400005	Acres	8.860
Legal: SW SE EX TRACTS SEC17-T86N-R19W Parcel number 861920200008	Acres	37.470
	. Acies	37.470
Legal: NE NE EX PARCELS B & D SEC20-T86N-R19W		
Parcel number 861921226001	Acres	25.140
Legal: NE NE W OF R.R. EX S 220' W400' SEC21-T86N-R19W		
Parcel number 861929200003	Acres	37.580
Legal: NW NE EX PARCEL'S "A & B" SEC29-T86N-R19W		
Parcel number 861929200004	Acres	40.000
Legal: NE NE SEC29-T86N-R19W		
Parcel number 861929200005	Acres	38.000
Legal: SW NE SEC29-T86N-R19W	-	
Legal: <u>SW NE SEC29-T86N-R19W</u> Parcel number 861929200006	Acres	39.000
	. Acres	33.000
Legal: SE NE SEC29-T86N-R19W		00.050
Parcel number 861929300002	Acres	36.250
Legal: SW SW EX CEM SEC29-T86N-R19W		
Parcel number 861929300005	Acres	48.740
Legal: E50A E 1/2 SW SEC29-T86N-R19W		
Parcel number 861929300006	Acres	35.920
Legal: NW SW EX 2.08A TR IN NE COR SEC29-T86N-R19W		
Parcel number 861929300007	Acres	28.590

Family Farm Tax Credit, page 3

Legal: W30A E 1/2 SW EX .67 ACRE TR SEC29-T86N-R19W		
Parcel number <u>861932300002</u>	Acres	40.000
Legal: NE SW SEC32-T86N-R19W		
Parcel number 861932300003	Acres	39.000
Legal: SW SW SEC32-T86N-R19W		
Parcel number 861932300004	Acres	40.000
Legal: <u>SE SW SEC32-T86N-R19W</u> Parcel number 861932300005	Acros	29.150
		29.130
Legal: NW SW EX 9.85A TR SEC32-T86N-R19W	A	20.000
Parcel number 861932400001	Acres	20.000
Legal: W 1/8 SE SEC32-T86N-R19W		
Parcel number 862002100004	Acres	40.000
Legal: SE NW SEC2-T86N-R20W		
Parcel number 862002100005	Acres	35.480
Legal: NE FRL NW EX W500' N260' - PARCEL "A" SEC2-T86N-R20W		
Parcel number 862003100001	Acres	35.020
Legal: NW FRL NW SEC3-T86N-R20W		
Parcel number 862003100005	Acres	31.860
Legal: SW NW EX TRACT SEC3-T86N-R20W		
Parcel number 862004200003	Acres	40.000
Legal: SW NE SEC4-T86N-R20W		
Parcel number 862004200004	Acres	40.000
Legal: SE NE SEC4-T86N-R20W Parcel number 862004300002	Acres	40.000
		40.000
Legal: NE SW SEC4-T86N-R20W	A	2.020
Parcel number 862004300004	Acres	2.930
Legal: E3A SW SW SEC4-T86N-R20W	**	
Parcel number 862004300005	Acres	38.860
Legal: SE SW SEC4-T86N-R20W		
Parcel number 862013300001	Acres	39.000
Legal: NW SW SEC13-T86N-R20W		
Parcel number 862013300002	Acres	40.000
Legal: NE SW SEC13-T86N-R20W		
Parcel number 862013300004	Acres	39.000
Legal: SE SW SEC13-T86N-R20W		
Parcel number 862013400001	Acres	20.000
Legal: <u>W20A NW SE SEC13-T86N-R20W</u> Parcel number 862013400002	Acres	20.000
		20.000
Legal: E20A NW SE SEC13-T86N-R20W		

F	amily Farm Ta	x Credit, page 4
Parcel number 862013400003	Acres	33.150
Legal: N34A NE SE SEC13-T86N-R20W		
Parcel number 862013400005	Acres	35.220
Legal: S46A E 1/2 SE EXC E287FT SEC13-T86N-R20W		
Parcel number 862013400006	Acres	8.630
Legal: E287FT S92RDS SE SEC13-T86N-R20W		
Parcel number 862013400007	Acres	36.360
Legal: SW SE EX PARCEL "A" SEC13-T86N-R20W		
Parcel number 862014100002	Acres	39.000
Legal: NE NW SEC14-T86N-R20W		
Parcel number 862014100005	Acres	39.000
Legal: SE NW SEC14-T86N-R20W		
OE WY GEOTH-TOOK-R20VV	N-2-2-	
I the undersigned declare under namelties of perium, or false scutificate the	-4 h	a al Alada
I, the undersigned, declare under penalties of perjury or false certificate, the claim, and, to the best of my knowledge and belief, it is true, correct, and co	at i nave examin omplete	ed this
	imploto.	
Applicant signature Handel Handel Date:	8/29/2	020
ASSESSOR USE ONLY		
Received by:	9-2-21	020
Allowed: 🛛 Disallowed:		
	Date	
Board of Supervisor Chairperson:	Date:	

School Levy: Amount of Credit:

Assessed Value:





Iowa Code Chapter 425A

54-023a (12/19/19)

This application must be filed or postmarked to your city or county assessor by November 1. An application filed or postmarked after November 1 will be considered as an application for the following year. Contact information for all assessors can be found at the Iowa State Association of Assessors website: (www.iowa-assessors.org.)

Applicant information - Please Print
Name: Brown, Andrea F 1/2 Nelson, Linda Diane 1/2
Applicant mailing address: 28746 0 Avc
City: New Providence State: IA ZIP: 50206
Phone: Email:
Relationship to owner:
Select form of ownership: Partnership: Sole Proprietorship:
Family Farm Limited Liability Company: Family Farm Corporation:
Authorized Limited Liability Company: Property Owners Authorized Farm Corporation:
Name Andrea F Brown Ownership Share: 50 %
Property owner mailing address 28146 Q AUC
City: New Providence State: IA ZIP: 50206
Relationship of owners: Self / Sibling to other owner
Name: Linda Diane Nelson Ownership Share: 50 %
Property owner mailing address 32898 Q Auc
City: New Providence State: IA ZIP: 50206
Relationship of owners: Self/Sylving to other owner
Name: Ownership Share: %
Property owner mailing address
City: State: ZIP:
Relationship of owners:
Designated Person actively engaged in farming: The designated person must be personally involved in the production of crops or livestock on the eligible tracts on a regular, continuous and substantial basis:
Relationship of designated person to owner of property:

Family Farm Tax Credit, page 2 Is the tract leased or rented under a cash or crop share agreement Yes \ \ \ \ No If leased, what is the relationship of the lessee to the owner of the tract' Parcel number 862011400002 Acres 40.000 E 1/2 W 1/2 SE SEC11-T86N-R20W Parcel number 862011400003 39.000 Acres Legal: NE SE SEC11-T86N-R20W Parcel number 862011400004 Acres 39.000 Legal: SE SE SEC11-T86N-R20W I, the undersigned, declare under penalties of perjury or false certificate, that I have examined this claim, and, to the best of my knowledge and belief, it is true, correct, and complete. Applicant signature: Date: **ASSESSOR USE ONLY** 10-27-2020 Received by: Date: Allowed: Disallowed: Board of Supervisor Chairperson: Date: Assessed Value: School Levy: Amount of Credit:



Iowa Code Chapter 425A

This application must be filed or postmarked to your city or county assessor by November 1. An application filed or postmarked after November 1 will be considered as an application for the following year. Contact information for all assessors can be found at the Iowa State Association of Assessors website: (www.iowa-assessors.org.)

Applicant Information - Please Print

Name: Heiden, John C - Trust - 1/2 Heiden, John C - 1/2						
Applicant mailing address: 3857 - 330	th St		-		-	
City: Dows	State:	TA	ZIP:	50071	·	
Phone: 5/5-852-3377	- 	Email:	iheiden	145ac 2 gma	:1.com	
Relationship to owner:Setf						
Select form of ownership:	Partnershi	p:	S	Sole Proprietorship:	V	
Family Farm Limited Liability	/ Compan	y:	Family	Farm Corporation:		
Authorized Limited Liability Property Owners	Compan	v:	Authorized	Farm Corporation:		
Name John C Heiden			Ownership Sha	are: 50	%	
Property owner mailing address 2651 - 3	30 th	st				
City: Daws	State:	IA	ZIP:	50071		
Relationship of owners: Set						
Name John C Heiden-Trus	st		Ownership Sha	are: 50	%	
Property owner mailing address 2657 - 3	30th	St				
City: Dows	State:	TA	ZIP: _	50071		
Relationship of owners: Suf						
Name:			Ownership Sha	nre:	_ %	
Property owner mailing address						
City:	State:		ZIP:			
Relationship of owners:						
Designated Person actively engaged in farming: The designated person must be personally involved in the production of crops or livestock on the eligible tracts on a regular, continuous and substantial basis:						
Relationship of designated person to owner of property: Self Jouvev						

Family Farm Tax Credit, page 2

Is the tract leased or rented under a cash or crop share agreem	neni Yes 🔲 No 💢
If leased, what is the relationship of the lessee to the owner of t	he tract
Parcel number 892206100004	Acres 40.000
Legal: SE NW SEC6-T89N-R22W	
Parcel number 892206200003	Acres 40.000
Legal: <u>SW NE SEC6-T89N-R22W</u> Parcel number 892206200004	Acres 39.000
	Acres 33.000
Legal: SE NE SEC6-T89N-R22W Parcel number 892206300002	Acres 40.000
Legal: NE SW SEC6-T89N-R22W	
Parcel number 892206300005	Acres 10.650
Legal: SE SW EX PARCEL B SEC6-T89N-R22W	
Parcel number 892206400001	Acres 40.000
Legal: NW SE SEC6-T89N-R22W Parcel number 892206400002	Acres 39.000
Legal: NE SE SEC6-T89N-R22W	
Parcel number 892206400005	Acres 36.500
Legal: SE SE EX PARCEL B SEC6-T89N-R22W	
Parcel number 892206400007	Acres 10.890
Legal: SW SE EX PARCEL B SEC6-T89N-R22W	
I discondension of deals to the first firs	
I, the undersigned, declare under penalties of perjury or false ce claim, and, to the best of my knowledge and belief, it is true, cor	
Applicant signature: John Weiden	Date: 9-29-2020
ASSESSOR USE ON	
Received by: Counic Mesch	Date: 10-1-2020
Allowed: Disallowed:	5.00.65
Board of Supervisor Chairperson:	Date:
Assessed Value: School Levy:	Amount of Credit:





Family Farm Tax Credit

Iowa Code chapter 425A

This application must be filed or postmarked to your city or county assessor by November 1. An application filed or postmarked after November 1 will be considered as an application for the following year. Contact information for all assessors can be found at the lowa State Association of Assessors website: (www.iowa-assessors.org).

Name: Kent Sibura	mation - Please Print
Applicant mailing address: 2303 &	11 2 . 6 44
City: Winterset	State: <u>JA</u> , ZIP: <u>SOZ7J</u>
	Kinti Kiburze Aol, Com
Relationship to owner: <u>Same</u>	
Select form of ownership: Partner	ership: Sole proprietorship:
Family Farm Limited Liability Cor	mpany: Family Farm Corporation:
Authorized Limited Liability Con	mpany: Authorized Farm Corporation:
Property Owners:	
Name: Kent Kiburt	Ownership share: 100 %
Property owner mailing address: 2303	W Summet 3t,
	State: <u>JA</u> ZIP: <u>50273</u>
Relationship of owners:	
	Ownership share:%
Property owner mailing address:	
	State: ZIP:
Relationship of owners:	
	Ownership share:%
Property owner mailing address:	
	State: ZIP:
Relationship of owners:	
Designated Person actively engaged in farming:	The designated person must be personally involved
Relationship of designated person to owner of pro	

Family Farm Tax Credit, page 2

is the tract leased or rented under a cash or crop sha	are agreeme	nt? Yes No ☐
If leased, what is the relationship of the lessee to the	owner of the	e tract?
Parcel number: Stel9 30300007 added je	_ Acres:	18
Legal: 30 - 86 - 19		
Legal: 30 - 816 - 19 Parcel number: 8161930400004 will ju	Acres:	39
Legal. 50- 86 - 19		
Parcel number: 861930400003 added in	Acres:	40
Legal: 30-86-19		
Legal: 30-86-19 Parcel number: 861931160003 add je	Acres:	
Legal		
Parcel number:	Acres:	
Legal:		
I, the undersigned, declare under penalties of perjur claim, and, to the best of my knowledge and belief, it i	y or false ce s true, correc	ertificate, that I have examined this ct, and complete.
M 111 -		Date: 10-9-20
		Date. 70 7 CO
ASSESSOR US	SE ONLY	
Received by: Course Mesch	_	Date: 10-14-2020
Allowed: □ Disallowed: □		
Board of Supervisor Chairperson:		Date:
Assessed value: School levy:		





Iowa Code Chapter 425A

54-023a (12/19/19)

This application must be filed or postmarked to your city or county assessor by November 1. An application filed or postmarked after November 1 will be considered as an application for the following year. Contact information for all assessors can be found at the Iowa State Association of Assessors website: (www.iowa-assessors.org.)

Applicant Information - Please Print

Name: Nelson, Daniel G Nelson, Linda Dia	ne		
Applicant mailing address: 33898	Avc		
City: New Providence	State: TA	ZIP: 50206	
Phone:	Email:		
Relationship to owner: Suf			
Select form of ownership:	Partnership:	Sole Proprietorship:	X
Family Farm Limited Liabil	lity Company:	Family Farm Corporation:	
Authorized Limited Liabil Property Owner:	lity Company:	Authorized Farm Corporation:	
Name Daniel 6 & Londa Diane	Nelson	Ownership Share: L&D	_%
Property owner mailing address 32898 City: New Providence	State: IA	ZIP: 50206	_
Relationship of owners: Self			
Name:		Ownership Share:	_%
Property owner mailing address		4	
City:	State:	ZIP:	
Relationship of owners:			
Name:		Ownership Share:	%
Property owner mailing address			-
City:	State:	ZIP:	
Relationship of owners:			
Designated Person actively engaged in farmir in the production of crops or livestock on the ebasis:	ng: The designated eligible tracts on a re	person must be personally involved egular, continuous and substantial	
Relationship of designated person to owner of	property:		

Family Farm Tax Credit, page 2

Is the tract leased or rented under a c	ash or crop share agreement	Yes No	
If leased, what is the relationship of th	e lessee to the owner of the t	ract'	
Parcel number 862029300003		Acres	36.170
Legal: SW SW EX PARCEL B SEC29-	T86N-R20W		
Parcel number 862029300006		Acres	39.000
Legal: <u>SE SW SEC29-T86N-R20W</u>			
I, the undersigned, declare under pena claim, and, to the best of my knowledg	alties of perjury or false certifi le and belief, it is true, correct	cate, that I have examin , and complete.	ed this
Applicant signature: Pan Jelen		Date: 10/27/202	.0
	ASSESSOR USE ONLY		
Received by: Council M	resch	Date: 10-21-3	020
Allowed: Disallowed:			
Board of Supervisor Chairperson:		Date:	
Assessed Value:	School Levy:	Amount of Credit	





Iowa Code Chapter 425A

54-023a (12/19/19)

This application must be filed or postmarked to your city or county assessor by November 1. An application filed or postmarked after November 1 will be considered as an application for the following year. Contact information for all assessors can be found at the Iowa State Association of Assessors website: (www.iowa-assessors.org.)

Applicant Information - Please Print

Name: Nelson,	Daniel G Nelson, L Diane			
Applicant mailing a	address:			
City:		State:	ZIP:	
Phone:		Email		
Relationship to ow	ner:			
Select form of owr	nership:	Partnership:	Sole Proprietorship:	
	Family Farm Limited Liabil	lity Company:	Family Farm Corporation:	
Property Owners	Authorized Limited Liabil	lity Company:	Authorized Farm Corporation:	
			Ownership Share:	%
Property owner ma	ailing address		ZIP:	
Relationship of ow	ners:			
Name:			Ownership Share:	_ %
Property owner ma	ailing address			
City:		State:	ZIP:	
Relationship of ow	ners:			
Name:			Ownership Share:	%
Property owner ma	ailing address			
City:		State:	ZIP:	
Relationship of ow	ners:			
Designated Persor in the production o basis:	n actively engaged in farmir f crops or livestock on the e	ng: The designated eligible tracts on a	l person must be personally involved regular, continuous and substantial	

Family Farm Tax Credit, page 2 Is the tract leased or rented under a cash or crop share agreement Yes \ \ \ \ No If leased, what is the relationship of the lessee to the owner of the tract' Parcel number 862027300003 Acres 3.710 Legal: PARCEL A IN SW SW (COM SW COR N445.3' POB N370.7' E470' S370.7' W470' POB) SEC27-T86N-R20V Parcel number 862028400005 Acres 3.700 Legal: PARCEL A IN SE SE (COM SE COR N625.5' POB W480' N416.5' E480'S170'W150'S170' E150' S76.5' POI us additutor I, the undersigned, declare under penalties of perjury or false certificate, that I have examined this claim, and, to the best of my knowledge and belief, it is true, correct, and complete. Applicant signature: Date: **ASSESSOR USE ONLY** Received by: Date:____ Allowed: Disallowed: Board of Supervisor Chairperson:

School Levy: Amount of Credit:

Assessed Value:



Application for Family Farm Tax Credit lowa Code Section 425A

This application must be filed or mailed to your city or county assessor by November 1. An application filed or postmarked after November 1 will be considered as an application for the following year. Contact information for all assessors can be found at the Iowa State Association of Assessors website: www.lowa-Assessors.org.

Applicant Contact Information – Please Print

Name:		
Phone: ()		
Claimant: Trawpe, Willia	i de la companya de	
Select form of ownership: Sole Proprietor	ship Authorized Farm Corporation tited Liability Company Authorized Li	
Property Owners:		
Name: William Lee Trampe	Ownership Share: 10090 Relation	ship of Owners: Self
Name:	Ownership Share: Relation	ship of Owners:
Name:	Ownership Share: Relation	ship of Owners:
	ning: The designated person must be persona continuous, and substantial basis:	
Relationship of designated person to owner	of property: SUF	
is the tract leased or rented under a cash o	r crop share agreement? Yes	lo 🗶
f leased, what is the relationship of the less		
	Legal 5/26W NE 22-88-3	
Parcel # 682022276007	Legal Trin SE NE 22-88-	20 Acres 2.30
Parcel #	Legal	Acres
Parcel #	Legal	Acres
Parcel #	Legal	Acres
property is legally or equitably owned by the designated person who is actively engaransferred, the buyer or transferee who who art of a distribution made according to charequired to file for the credit. In the case where	be allowed on that tract for successive years at person or that person's spouse on July 1 aged in farming remains the same during the ishes to qualify will file for the credit. Howeverter 598, the transferee who is the spouse remains the same but the pert. The owner must provide written notice if the same of the same but the pert.	of each of those successive years, and ese years. When the property is sold or er, when the property is transferred as etaining ownership of the property is not eson who is actively engaged in farming
credit under section 425A.3 is allowed will	or of a change in the person who is actively en I be liable for the amount of the credit plus collected by the county treasurer in the same artment of Revenue.	a penalty equal to five percent of the
declare that, to the best of my knowledge a	and belief, the information provided on this cla	nim is true, correct and complete.
Claimant Signature: Mulliam	fee frampe	Date 8-24-2020
Received by: Council Win	esch	Date: 8-25-2020
Approved X Denied Board of Su	pervisor Chairperson:	Date
Assessed Value:	School Levy:	mount of Credit:



lowa River Valley Early Childhood Area Board PO Box 365, lowa Falls, IA 50126 * 319.361.7387 iarivervalleyeca@gmail.com www.iowarivervalleyeca.com



HARDIN COUNTY AUDITOR

Dear BJ Hoffman -

Hello! My name is Carrie Kube and I serve as the Director for the Iowa River Valley Early Childhood Area Board. As a non-profit, our primary goal, is to "Ensure every child beginning at birth, will be healthy and successful."

<u>YOU</u> have been identified by our Board as someone who cares about the education of young children and the community they grow up in. We feel you would be an excellent applicant for our Board and we highly encourage you to apply. Here is how <u>YOU</u> can change lives for children in your community...

As an lowa River Valley Early Childhood Area Board member, you will work with community volunteers and programs to build positive outcomes for children. Our work focuses on children age 0-5 and their families in Hardin and Marshall County. Through state appropriations from Early Childhood lowa, we are active in providing preschool tuition scholarships to low-income children, improving child care environments, increasing quality child care capacity, preschool transportation services, early literacy and family support services. This is done by awarding grants to area programs. Ultimately, we work together because we have a *strong* commitment to our communities.

It is my sincere hope that you would consider applying for membership and joining the Iowa River Valley Early Childhood Area Board. I have also included common questions and answers for you to review. I also encourage you to visit our website to learn more at www.iowarivervalleyeca.com.

If at any time you have more questions, please contact me directly at my office, (319) 361-7387 or by email at iarivervalleyeca@gmail.com. Zoom options are available.

Thank you for your time and careful consideration. I look forward to hearing from you.

Sincerely,

Carrie J. Kube

Cavru Fruk

lowa River Valley Early Childhood Area Board Director

Board Membership Q&A

A brief guide to being an active member for the lowa River Valley Early Childhood Area Board.



When and where are meetings held?

A: The third Tuesday of September, November, January, March, May and June at the BCLUW Middle School Library at 4:30PM. (subject to change). Zoom is offered when possible or during national health crisis.

THE WAY

Q: What are the meeting attendance requirements.

A: Meetings are held six times per year. Attendance is required at three or more meetings to remain an active member.

W. W. W.

Q: How long are the membership terms?

A: Terms are for three years. A Board Member may serve up to two terms.

THE THE PARTY OF T

Q: How many members are there on the lowa River Valley Early Childhood Area Board?

A: Board Membership consists of 9-15 Board Members from Hardin and Marshall County.

THE WAY

Q: How does the Board Communicate?

A: Email serves as the primary function for Board communication. All Board Meeting documentation is available online through Google Docs. A minimal amount of communication occurs through phone and/or text messaging.

THE THE PARTY

Q: Do I have to serve on a committee?

A: Yes, membership is required on one of three committees: Board Administration, Fiscal Oversight, and Quality Evaluation. Each committee meets 1-2 times per year.

THE WAY

Q: What if I receive funds directly or indirectly from the Board?

A: You will be ineligible to apply, unless it for representation as a consumer or an elected official.

The state of the s

Q: Is this a paid position or is there financial compensation?

A: All members of the Board are volunteers and will not receive financial compensation.

Iowa River Valley Early Childhood Area Board * PO Box 365 Iowa Falls, IA 50126 * 319.361.7387 * iarivervalleyeca@gmail.com

Application for Membership

IOWA RIVER VALLEY EARLY CHILDHOOD AREA BOARD

Name:			
Address:			
Number & Street	City	State	Zip
Telephone Numbers: Home ()	Cell ()		
E-Mail:			
Resident of: Marshall County	Hardin County	Other	
Where are you employed? What are	your primary duties?		
What is your prior Nonprofit experie have served on.	ence? Elaborate on different local or		
Why do you want to be a member of contribute to this board?	f the lowa River Valley Early Childho		
If you are selected, which committee	e are you most interested in?		
☐ Board Administration	☐ Fiscal Oversight	Quality E	
	ver Valley Farly Childhood Board?		valuation
How did you hear about the lowa Riv	ver valley carry chilumood board:		evaluation
How did you hear about the lowa Riv	☐ IRVECA Website	☐ Commu	
		☐ Commu Present	nity
	☐ IRVECA Website		nity
□ Board Member□ Media	☐ IRVECA Website ☐ Social Media	Present	nity

Return to: Carrie Kube

Early Childhood Iowa Director PO Box 365, Iowa Falls, IA 50126

319.361.7387

iarivervalleyeca@gmail.com www.iowarivervalleveca.com



"Beginning at birth, every child in Hardin and Marshall County will be physically, mentally, socially and spiritually healthy."



HARDIN COUNTY COURTHOUSE 1215 EDGINGTON AVE. ELDORA, IA 50627



MAR 25 2021

HARDIN COUNTY Employee Change of Status Report

HARDIN COUNTY AUDITOR

				THE STATE OF
Please enter the followi	ng change(s) as of _	04/07/2021		
		Date		
Name: Heath Hanse	en		_ Department: Se	econdary Roads
Address: 10143 Co H	Hwy S33		Position: Truck	
Alden	IA	50006	Salary/Hourly Ra	ate: \$21.50/hr
City	State	Zip Code	•	
Fund: 20000 - Secon	ndary Road Fund		_	
Status: X Full-time	e Permane	nt Part-time	Temporary/Seasona	l Part-time
Reason of Change:				
⊠ Hired	Resignation			
Promotion	Retirement			
Demotion	Layoff			
Pay Increase	Discharge			
Leave of Absence	Dates		_	
Other: 25 cent pay ra		th probationa	ry period.	
other.		<u> </u>	. y politou.	
Dates of Employment:				rk
	From	То	(if applicable)	
Beyond the last day of v	work, the following	vacation time v	was (or will be paid):	From To
				rioin 10
Authorized by:				
	Elected Official or	Department Head		Date
Authorized by:				
	Board of S	upervisors		Date